# ARES ADVANCED MULTI - CHANNEL AUTOMATIC RESISTIVITY & IP SYSTEM



2D/3D Resistivity & IP Tomography VES, RP, SP Measurements Continuous or Timed Survey Remote Control Option

Active Multi-Electrode Cables Passive Cables with Switch Box Roll-Along Possibility

Easy Operation with Graphical Screen Data Download via USB Port or Flash Disk Supply from 12 V Battery or AC/DC Convertor GPS Connectivity

#### **Applications:**

groundwater exploration, geotechnical investigation, monitoring of dams and dikes, environmental studies, geological survey, mineral prospecting, archaeology, detecting of cavities and buried objects, underwater, marine, borehole and cross-hole measurements.



select X

**ARES II** Advanced resistivity & IP imaging system equipped with 10 channel receiver convenient for all kinds of geophysical survey. ARES II keeps compatibility with all ARES multi-electrode accessories.

One ruggedized weatherproof unit integrates transmitter with receiver and control unit completed with rich software support for many measuring methods.

#### **ARES II - Technical Specifications**

Transmitter	
Power	up to 850 W
Current	up to 5 A (24 bit resolution)
Voltage	2000 V <sub>p-p</sub> (actually applied voltage automatically optimizes level of measured potential)
Providence	full electronic protection, energy efficiency up to 91%, passive cooling without ventilation holes
Receiver Number of channels	10
Input voltage range	$\pm 20 V_{p-p}$ (24 bit resolution), different range optionally
Input impedance	$\simeq 20 \text{ M}\Omega$
Mains frequency filtering	50 or 60 Hz selectable notch filter (140 dB suppression)
Measuring methods	2D/3D/4D Multi-Electrode Resistivity and IP Tomography VES – Vertical Electrical Sounding (resistivity and IP)
	RP – Resistivity and IP Profiling
	SP – Self Potential
	cross-hole tomography
	moving applications with GPS
Supported arrays	Wenner Alpha / Beta / Gamma, Wenner-Schlumberger, Dipole-Dipole, Pole-Dipole, Reverse Pole-Dipole,
oupported arrays	Pole-Pole, Equatorial Dipole-Dipole, Cross-Hole, Borehole-Surface, user defined configurations
Management factures	
Measurement - features	checking of grounding automatic calibration
	automatic pulse cycling and checking of measured values
	easy interruption and continuation of measurement
	capability of profile prolongation by means of multi-electrode cable roll-along procedure
Total accuracy	better than 1% (typically)
IP - Induced Polarization (Chargeability)	up to 20 adjustable IP-windows, each max. 30 s, step 20 / 16.66 ms
Pulse	0.2 s – 30 s, step 0.1 s
SP compensation	constant and linearly varying SP cancellation
Stacking	manual or automatic (with self-adaptive setting)
Stored values	adjustable optimum measured voltage and maximum acceptable measurement error position of the measured point, output current and voltage, input potential, SP, apparent resistivity,
Stored values	standard deviation, chargeability with standard deviation for up to 20 IP windows
Number of electrodes	max. 65000 in one array
Control unit	easy-control system with alphanumeric keyboard and graphic 4.7" high resolution LCD display easy real time horizontal and vertical data consistency checking and data remeasuring
	real time decay curve on display
	measuring system can be upgraded via internet
	safety switch
Memory	256 MB, 100 files, more than 5 mil. readings
PC Interface	USB
PC software	provides data download and export for processing programs (RES2DINV / RES3DINV, Surfer, IPI2WIN
Deveneration	and others) as well as upload of measuring procedures
Power supply	12 V car battery or 12 V attachable battery pack, 12 V electronic power supply, AC/DC adapter for office
Connectors	current and potential sockets, data download (USB and flash disk), GPS, battery and a universal one for all measuring accessories
Dimensions	15 x 21 x 40 cm
Weight	5.9 kg
Ambient conditions	-10°C to +60°C, weatherproof
Standard Accessories:	Optional accessories:
Transport case	Multi-electrode cable II sections

- Transport case
- T-piece (for connection of multi-electrode cable sections and cables for current and potential electrodes)
- Cable for external 12 V battery (protective)
- VES & profiling adapter II
- AC/DC adapter (for all countries)
- USB cable
- PC software ARES (MS Windows based)
- User manual

- Multi-electrode cable II sections
- Switch box II (48-line adapter) for passive multi-electrode cables
- T-piece for single channel accessories
- 12 V attachable battery pack with fast 3-stage battery charger
- 12 V electronic power supply
- Cable reels
- Stainless steel electrodes, non-polarizable electrodes
- Processing software for 2D/3D inversion, mapping and VES interpretation
- RS232, Radio, GSM remote control sets

## **ARES II Accessories**





ARES II Remote Control



VES & Profiling Adapter II

1-channel Multi-Electrode Cable II (cable section, switch box) MCS5/R

ME II/5-5



10-channel Switch Box II for Passive Multi-Electrode Cable (48 lines)



5-channel Multielectrode Cable II (cable section, switch box)

10-channel Multi-Electrode Cable II (cable section, switch box, reel) ME II/10-5

### Recommended measuring sets for resistivity & IP tomography

These configured sets are offered at discounted prices.

### Advanced active cable set with 48 electrodes - RES4-AACTIVE

ARES II/1 + 6 pcs of MCS5/R active cables (each with 8 outlets at 5 m spacing, 2 plastic transport boxes, each with 3 cables)



Advanced single channel lightweight system for 2D, 3D, 4D survey with optimized current and potential lines and easy roll-along possibility. ARES II/1 main unit offers comfortable enhanced operation with graphic screen as well as possibility of upgrade to 10-channel system.

#### 5-channel advanced active cable set with 72 electrodes - RES5-5CH

ARES II/10 + 9 pcs of ME II/5-5 active cables (each with 8 outlets at 5 m spacing and section switch box, 3 plastic transport boxes, each with 3 cables)

3 plastic transport boxes, each with 3 cables)



5-channel lightweight system for 2D, 3D, 4D survey on longer profiles and for advanced IP measurement equipped with optimized current and potential lines and easy roll-along possibility.

This set can be completed with next cable sections up to several hundreds of outlets in one cable line.

#### 10-channel advanced active cable set with 120 electrodes - RES6-10CH

ARES II/10 + 10 pcs of ME II/10-5 active cables (each with 12 outlets at 5 m spacing and section switch box on the reel)



Top performance 10-channel system for fast 2D, 3D, 4D survey on longer profiles and for advanced IP measurement equipped with optimized current and potential lines and easy roll-along possibility.

This set can be completed with next cable sections up to several hundreds of outlets in one cable line.

#### Water set - RES8-WATER

ARES II/10 + Switch box II (10 channels, 48 lines)

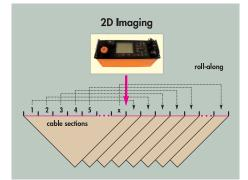


This set (completed with special water cables - not included in the set price) serves both for water level continuous measurement with GPS positioning and for borehole investigations (borehole-borehole, borehole-surface).

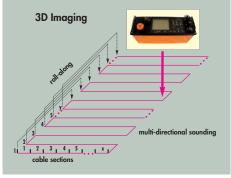


ARES II Set in Transport Case

### **Supported Ways of Measurement**

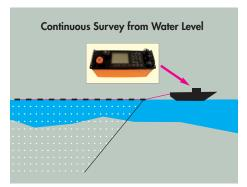


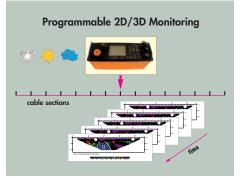
Vertical Electrical Sounding Current Voltage



Borehole-Borehole and Borehole-Surface Surveys ......

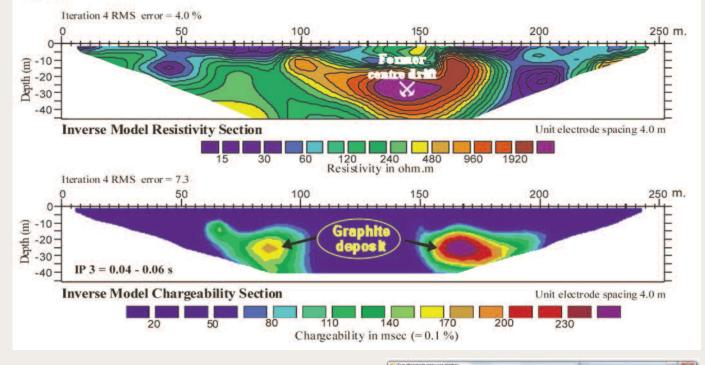
LIIIII



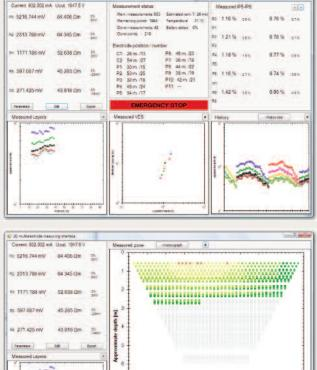


#### Natural Graphite Deposit

IP Section performed above former drift of graphite mine shows position of deposit. Position of the drift as well as rather complicated geological structure are seen from accompanying resistivity section.







Position [m]



Ječná 29a, 621 00 Brno, Czech Republic Tel.: +420 549 522 919, 916 Fax: +420 549 522 915 E-mail: info@gfinstruments.cz www.gfinstruments.cz

#### **REPRESENTED BY:**